

46–48 HIGH STREET, NEEDHAM MARKET, SUFFOLK

ARCHAEOLOGICAL EVALUATION



Report Number: 1034 August 2013



46 – 48 HIGH STREET, NEEDHAM MARKET, SUFFOLK

ARCHAEOLOGICAL EVALUATION

Prepared on behalf of:

Peter Breitsprecher 42-44 High Street Needham Market Stowmarket Suffolk IP6 8AP

By: Martin Brook BA

Britannia Archaeology Ltd
115 Osprey Drive
Stowmarket
Suffolk
IP14 5UX

T: 01449 763034

<u>info@britannia-archaeology.com</u> <u>www.britannia-archaeology.com</u>

Registered in England and Wales: 7874460

August 2013

Site Code	NDM 035	NGR	TM 089 550
Planning Ref.	1694/13	OASIS	britanni1- 157030
Approved By:	Tim Schofield	Date	August 2013



CONTENTS

	Abstr	act	Page 2				
1.0	Intro	Page 3					
2.0	Site D	Page 3					
3.0	Plann	ing Policies	Page 4				
4.0	Archa	eological Background	Page 6				
5.0	Proje	ct Aims	Page 6				
6.0	Proje	ct Objectives	Page 7				
7.0	Field	work Methodology	Page 7				
8.0	Prese	entation of Results	Page 7				
9.0	Depos	sit Model	Page 8				
10.0	Discu	ssion & Conclusion	Page 9				
11.0	Proje	ct Archive & Deposition	Page 9				
12.0	Ackno	owledgments	Page 10				
	Biblio	graphy	Page 11				
Appei	ndix 1	Deposit Tables and Feature Descriptions	Page 12				
Appei	ndix 2	OASIS Sheet	Page 14				
Appei	ndix 3	HER Data	Page 16				
Figure	·						
Figur							
Figur 		Trench 1, Archaeological DP'S, Section & Plan	1:50				
Figur	e 4	Trench 1, Archaeological DP'S, Section & Plan	1:50				



Abstract

In August 2013 Britannia Archaeology Ltd (BA) undertook an archaeological trial trench evaluation on 46 – 48 High Street, Needham Market, Suffolk (NGR TM 089 550) in advance of the residential development of the site.

Background research for the project indicated that evidence for Medieval and Post-medieval back-yard/industrial activity associated with the buildings of the Medieval Town Core would most likely be encountered.

The evaluation revealed five phases of activity, the most recent phase comprised the laying of the concrete car park. This surface was removed prior to excavation of the trial trenches.

A second phase of modern activity comprising rubbish pits 1006 and 1008 cut through Levelling Layer 1000. This layer 1000 formed the third phase of activity truncating and sealing existing modern features and preparing the site for the laying of the concrete.

The fourth phase of modern activity comprised rubbish pits and an early modern wall (1004) relating to structures associated with the buildings fronting High Street. The final phase relates to earlier agricultural activity and was a homogenous subsoil layer (1001).

Despite the high potential for medieval and post medieval back-yard/industrial activity no features predating the early modern period were present.



1.0 INTRODUCTION

On 19th and 20th, August 2013 Britannia Archaeology Ltd (BA) undertook an archaeological trial trench evaluation at 46 – 48 High Street, Needham Market, Suffolk (NGR TM 089 550) in response to a design brief issued by Suffolk County Council, Archaeology Service/Conservation Team (SCCAS/CT) (Antrobus. A, dated 01/08/2013). The work was commissioned to comply with a condition of planning permission reference 1694/13 in advance of the residential development of the site.

The works comprised the excavation of two trial trenches measuring $8.00 \times 1.80 \text{m}$ and $5.00 \times 1.80 \text{m}$ (Figure 1).

2.0 SITE DESCRIPTION

The site is located within an area of garden and hard-standing behind 46 and 48 High Street in Needham Market, in an area dominated by shops and housing estates. It lies within the Medieval core (NDM 026) of the town and therefore had the potential to disturb heritage assets during its development.

The site lies at a height of approximately 22m AOD, the bedrock geology is described as Newhaven Chalk Formation; a sedimentary deposit formed 71 to 86 million years ago in the Cretaceous Period when the local environment was dominated by warm chalk shelf seas often consisting of a calcareous ooze comprising microscopic plankton remains (BGS, 2013).

The bedrock is overlain by Glaciofluvial deposits of the Mid Pleistocene, consisting of sand and gravel formed up to 2 million years ago in the Quaternary Period. The Local environment then was dominated by ice age conditions, rocks being formed by the action of glaciers that scoured the landscape depositing moraines of till with outwash sand and gravel from seasonal and post glacial meltwaters (BGS, 2013)

2.1 Site Visit 14.08.13

A site visit was undertaken on the 14th August 2013, to assess the ground conditions. Access could be gained from the private road off High Street that runs to the centre-east of the building plot. The concrete hard-standing had been removed and spoiled in two heaps that were still present within the plot. TT2 needed to be moved in order to allow excavation (DP's 1 & 2 and Figure 1 below); no other issues were noted during the site visit.



DP1



Site shot, looking north-west towards area of TT1.

DP2



Site shot, looking west towards area of TT2.

3.0 PLANNING POLICIES

The archaeological investigation was carried out on the recommendation of the local planning authority, following guidance laid down by the *National Planning and Policy Framework* (NPPF, DCLD 2012) which replaces *Planning Policy Statement 5: Planning for the Historic Environment* (PPS5, DCLG 2010). The relevant local planning policy is the *Mid Suffolk District Local Plan;* (1998) which is due to be replaced with the *Mid Suffolk District Local Development Framework* in the near future.

3.1 National Planning Policy Framework (NPPF, DCLG March 2012)



The NPPF recognises that 'heritage assets' are an irreplaceable resource and planning authorities should conserve them in a manner appropriate to their significance when considering development. It requires developers to record and advance understanding of the significance of any heritage assets to be lost (wholly or in part) in a manner proportionate to their importance and the impact, and to make this evidence (and any archive generated) publicly accessible. The key areas for consideration are:

- The significance of the heritage asset and its setting in relation to the proposed development;
- The level of detail should be proportionate to the assets' importance and no more than is sufficient to understand the potential impact of the proposal on their significance;
- Significance (of the heritage asset) can be harmed or lost through alteration or destruction, or development within its setting. As heritage assets are irreplaceable, any harm or loss should require clear and convincing justification;
- Local planning authorities should not permit loss of the whole or part of a heritage asset without taking all reasonable steps to ensure the new development will proceed after the loss has occurred;
- Non-designated heritage assets of archaeological interest that are demonstrably of equivalent significance to scheduled monuments, should be considered subject to the policies for designated heritage assets.

3.2 Mid Suffolk Local Plan (1998).

The local plan for Mid Suffolk deals with development on archaeological sites in policy HB14, this states the following:

- Where there is an overriding case for preservation, planning permission for development that would affect an archaeological site or setting will be refused.
- Having taking archaeological advice, the district planning authority may decide that development can take place subject to either satisfactory measures to preserve the archaeological remains in situ or for the site to be excavated and the findings recorded. In appropriate cases the district planning authority will expect a legally binding agreement to be concluded or will impose a planning agreement to be concluded or will impose a planning condition requiring the developer to make appropriate and satisfactory provision for the excavation and recording of the archaeological remains.

In section 2.2.3 of the Local Plan the Heritage and Listed Building objectives are:-

- to maintain or enhance the quality of Mid Suffolk's heritage, particularly through safeguarding its Conservation Areas and Listed Buildings
- to protect ancient monuments and their settings
- to give protection to parks and gardens of historic or landscape importance
- to control change in ways that will protect the character of towns and villages and their settings
- to give protection to archaeological sites and to ensure they are properly investigated and recorded if such sites are disturbed by development.



4.0 ARCHAEOLOGICAL BACKGROUND

The following archaeological background utilises the Suffolk Historic Environment Record (500m search centred on the site), English Heritage PastScape (www.pastscape.org.uk), and the Archaeological Data Service (www.ads.ahds.ac.uk) (ADS) (Figure 2). There are 127 entries within the 500m search area, 22 Monument entries, 12 Events, and 93 Listed Buildings (numbers not reproduced in Figure 2 because they are too numerous). Due to the large amount of entries only those nearest the site will be discussed (See Appendix 3 for the full tables).

Prehistoric activity is fairly sparse within the search radius, however 100m to the north of site at The Pightle (NDM 008), early and later Mesolithic struck flints were recovered during a trial trench evaluation and Neolithic pottery sherds were also located.

Anglo-Saxon activity has been recorded also during excavations at The Pightle (NDM 008) 100m to the north, where a settlement overlooking the Gipping Valley was revealed. Recent excavations at the former Unilever site immediately to the north and east (NDM 033) recorded a prehistoric barrow and further remains of the Anglo-Saxon settlement as well as those of Roman origin. Roman pottery sherds were also recovered during excavations to the rear of 95 High Street (NDM 012).

The site itself is located within the Medieval core of Needham Market (NDM 026). At 95 High Street Medieval pottery sherds were recovered during the development of a small extension to the rear of the property (NDM 012), pits and postholes were also recorded in trial trenches at The Pightle (NDM 008).

Standing Late Medieval and Post-medieval remains are located at numbers 40, 40a, 42, and 44 High Street, where a range of structures have been listed that date from the 1600's that have been modified over the centuries. One of the structures parallel to 42 High Street is believed to have been used in the malting industry up until the 19th century. At 56 High Street the building has been Grade II Listed and dates to the 16th Century, it was probably built as an extension for 52 and 54 High Street which are also Grade II Listed. Fifty High Street is another Grade II Listed building which formally had a jetty that ran along the street frontage, it is believed to be of early 16th Century origin.

It was most likely that Medieval and post-medieval back-yard and industrial activity associated with the buildings of the Medieval Town Core would be present within the two trial trenches. However Anglo-Saxon and earlier remains have also been recorded within the vicinity.

5.0 PROJECT AIMS

The broad aims laid out in the SCCAS/CT brief were to undertake a linear trenched evaluation of the development area to enable the archaeological resource, both in quality and extent, to be accurately quantified.



It also stated that the evaluation would aim to identify the date, approximate form and purpose of any archaeological deposit, together with its likely extent, localised depth and quality of preservation. To evaluate the likely impact of past land uses, and the possible presence of masking colluvial/alluvial deposits.

It would also establish the potential for the survival of environmental evidence, and provide sufficient information to construct an archaeological conservation strategy, dealing with preservation, the recording of archaeological deposits, working practices, timetables and orders of cost (Antrobus, A. 2013. Sections 4.1 and 4.2).

6.0 PROJECT OBJECTIVES

Research objectives for the project were in line with those laid out in *Research and Archaeology Revisited: a revised framework for the East of England,* East Anglian Archaeology Occasional Paper 24 (Medlycott, 2011).

7.0 FIELDWORK METHODOLOGY

The SCCAS/CT brief required the excavation of two trial trenches over an area that comprised 5% of the total development, in advance of the construction of a single dwelling with associated garage and parking (Figure 1). One trench measuring $1.80 \times 8.00 \text{m}$ was located within the proposed building footprint, and a second measuring $1.80 \times 5.00 \text{m}$ was targeted within the garage footprint and associated parking areas but had to be moved due to the presence of a concrete rubble spoil heap (Figure 1).

A mini digger fitted with a toothless ditching bucket was employed to machine down to the first archaeological horizon; thereafter all excavation work was undertaken by hand.

The archaeology was recorded using pro-forma record sheets, drawn plans, section drawings and appropriate photographs were taken.

8.0 DESCRIPTION OF RESULTS (Figs. 3 & 4)

Features and deposits are described below in trench order. Detailed information on all features and deposits can be found at Appendix 1.

Two trenches were excavated to a maximum depth of 1.20m below ground level exposing the full stratigraphic sequence. Natural drift deposits sloped gently down to the northeast. The features were of modern origin and comprise rubbish pits and building structures.

8.1 Trench 1 (Figs. 3)

Trench 1 was located in the centre of the site and contained three modern pits and a modern wall. No other archaeological features were present.



Two modern pits (1006 & 1008) were located in the north-western half of the trench. Pit 1006 was large and oval in plan and extended beyond the limit of the excavation. Its Fill 1007 comprised a compact mid-grey brown sand, silt and clay containing ceramic building material debris. Modern metalwork and blue and white china were present within the fill however none of these finds were retained. Pit 1008 was also oval in plan and contained a single fill (1009), which was very similar to Fill 1007. Pieces of plastic sheeting along with hard-core and building debris were contained within it but were once again not retained. Both pits were cut through Levelling Layer 1000 and represent the final phase of activity before the concrete was poured on the site forming the car park.

Large Pit 1010 was an irregular oval in plan and extended beyond the limits of the trial trench. Its single Fill 1011 comprised friable sand, silt and clay with a large amount of modern rubbish that included fragments from a fridge, metal work and parts from a bike. Pit 1010 was truncated by Levelling Layer 1000.

Construction Cut 1003 was linear in plan and extended beyond the limits of the trial trench. It contained Brick Wall 1004 and Backfill 1005. Brick Wall 1004, was located in the north-west end of the trench and comprised a linear course orientated north-east to south-west. Its corner was also present within the trench turning perpendicular to the north-west. Nine courses of stretched brickwork bonded with lime mortar survived *in situ*, the bricks dimensions were uniform measuring 220 x 110 x 70mm (L x W x D). This structure is most likely to be an outbuilding or outhouse associated with backyard activity relating to the houses presently fronting High Street. Single Backfill 1005 comprised midorange brown, friable sand, silt and clay interspersed with frequent ceramic building material debris. Construction Cut 1003 and Brick Wall 1004 were truncated by levelling Layer 1000.

8.2 Trench 2 (Figs. 4)

Trench 2 was located just to the south-west of Trench 1 and contained a single large modern pit (1012). No other finds or features other than those of modern date were present.

Large Pit 1012 extended beyond the limits of the trench and was oval in plan. It had gently sloping sides and an irregular base. Its Fill 1013 comprised mid-orange grey, compact sand, silt and clay and contained hard-core rubble and ceramic building material. Modern glass and metalwork was also present but none of these finds were retained.

9.0 DEPOSIT MODEL (Fig. 3 & 4)

The deposit model was broadly consistent across both trenches and full sample sections were recorded in each (Figures 3 & 4).



Levelling Layer 1000 was at the top of the stratigraphic sequence (to a maximum depth of 0.45m) and related to a recent phase of modern demolition and levelling associated with the clearing of the site before its transformation into a car park. Prior to the concrete being laid, two rubbish pits in Trench 1 (1006 & 1008) were cut through this layer and then sealed under the concrete that was poured at a later date.

Below Levelling Layer 1000 was Agricultural Subsoil Layer 1001 (present to a maximum depth of 0.92m). No finds were present within this layer.

At the base of the stratigraphic sequence and below Subsoil layer 1001 was Natural Drift Geology 1002. It comprised a mixture of mid yellow/orange, silty sand with moderately sized rounded and sub-angular flint inclusions.

10.0 DISCUSSION AND CONCLUSION

The evaluation revealed five phases of activity, the most recent phase comprising the laying of the concrete car park. The concrete surface was removed prior to excavation of the trial trenches. The second phase of activity being modern rubbish pits 1006 and 1008 which were cut through Levelling Layer 1000. Levelling Layer 1000 formed the third phase of activity truncating and sealing existing modern features and preparing the site to be concreted.

Phase four represents another period of modern activity comprising Pits 1010 and 1012 which were cut through Subsoil Layer 1001. Finds include parts of a fridge and a bike which securely dates this layer to the later part of the 20th century. Brick Wall 1004 forms part of a structure related to backyard activity associated with the buildings that front High Street. The dimensions and makeup of the bricks suggests that this was built within the last 100 years. All of the features within this phase were truncated and sealed by Levelling Layer 1000.

The third and final phase is associated with agricultural activity that was undertaken prior to the construction of the medieval buildings, comprising homogenous Subsoil Layer 1001 which contained no features or finds. No layers predating Subsoil 1001 were present. The potential for medieval and post medieval back-yard/industrial activity was believed to be high, however no features or finds predating the early modern period were present. It is clear that the site has suffered significant damage due to the modern excavation of rubbish pits present in the backyards of the properties to the rear of High Street.

11.0 PROJECT ARCHIVE AND DEPOSITION

A full archive will be prepared for all work undertaken in accordance with guidance from the *Selection, Retention and Dispersion of Archaeological Collections,* Archaeological Society for Museum Archaeologists, 1993. Deposition will be with the relevant museum or Suffolk County Council Archaeological Store subject to agreement with the legal landowner



where finds are concerned and in accordance with *Deposition of Archaeological Archives in Suffolk*, 2010.

The archive will be quantified, ordered, indexed, cross-referenced and checked for internal consistency. The material will be catalogued, labelled and packaged for transfer and storage in accordance with the guidelines set out in the United Kingdom Institute for Conservation's *Conservation Guidelines No.2* and the Archaeological Archives Forum's *Archaeological Archives, A guide to best practice, compilation, transfer and curation* (Brown, 2007).

12.0 ACKNOWLEDGEMENTS

Britannia Archaeology would like to thanks Mr Peter Breitsprecher for commissioning and funding the project.

We would also like to thank Abby Antrobus at Suffolk County Council Archaeology Service/Conservation Team for her advice and assistance throughout the project and the SCCAS/CT team.



BIBLIOGRAPHY

Brown, D.H. 2007. Archaeological Archives. A guide to best practice in creation, compilation, transfer and curation; Archaeological Archives Forum.

Brown, N. And Glazebrook, J. 2000. Research and Archaeology: a Framework for the Eastern Counties, 2. research agenda and strategy; East Anglian Archaeol. Occ. Paper 8.

Gurney, D. 2003. *Standards for Field Archaeology in the East of England*; East Anglian Archaeology Occasional Paper 14.

Institute for Archaeologists. 2010. Code of Conduct.

Institute for Archaeologists. October 2008. *Standard and Guidance for Archaeological Field Evaluation*.

Medlycott. 2011. Research and Archaeology Revisited: a revised framework for the East of England; East Anglian Archaeology Occasional Paper 24.

Mills. A. D, 2003. Oxford Dictionary of British Place Names. Oxford University Press.

United Kingdom Institute for Conservation, 1983. *Packaging and Storage of Freshly-Excavated Artefacts from Archaeological Sites;* Conservation Guidelines No. 2.

Websites:

The British Geological Survey (Natural Environment Research Council) – Geology of Britain Viewer - www.bgs.ac.uk/opengeoscience/home.html?Accordion2=1#maps

English Heritage PastScape www.pastscape.org.uk

Archaeological Data Service (ADS) www.ads.ahds.ac.uk

English Heritage National List for England www.english-heritage.org.uk/professional/protection/process/national-heritage-list-for-england

DEFRA Magic http://magic.defra.gov.uk/website/magic



APPENDIX 1 DEPOSIT TABLES AND FEATURE DESCRIPTIONS

TRENCH 1

Deposit Table

Trench No	Orientation NW-SE	Height A	OD 21.21m	Shot No
Sample Section No	Location SW	Side	Facing	NE Facing
Context No	Depth	Deposit Description	on	
1000	0.00 – 0.24m	Levelling Layer. M modern CBM debris	0 3	oose sand, silt and clay &
1001	0.24 - 0.92m	Agricultural Subsoil. Light orange grey, friable sandy silt		
1002	0.92 m+	Natural Drift Geolog	gy. Mid yellow o	range, loose silty sand and

Context Descriptions

Feature Context	Feature Type & Description (m)	Layer/Fill Context	Layer/Fill Description	Spot Date	Finds /g (sherds or number)	Other
1003	Construction Cut (2.30+ x 1.35 x 0.23m) Oval in plan, steep sides, concave base	1005	Mid orange brown, friable sand, silt and clay & CBM debris associated with structure construction and	Modern 20 th Century	5 (1) blue and white china – Not retained	Aligned NE/SW. Cut by Levelling Layer 1000
1004	Brick Structure (1.80+ x 0.48 x 1.20m+) linear in plan, 9 + courses of irregular stretcher brick work bonded with lime mortar		demolition			& Rubbish Pit 1003
1006	Rubbish Pit (1.29+ x 1.43+ x 0.99+m) Elongated oval in plan, very steep sides, flat base	1007	Mid grey brown, compact sand, silt and clay with CBM debris	Modern 20 th Century	Unidentified metalwork, white plastic tubing – Not retained	Cut through modern Levelling Layer 1000 & Pit 1003
1008	Rubbish Pit (1.04 + x 0.50 + x 0.86 m+) Elongated oval in plan, steep sloping sides, irregular base	1009	Dark grey brown, compact sand, silt and clay mixed with hard-core and rubble	Modern 20 th Century	Contained plastic sheeting, building debris and metal pipe – Not retained	Cuts 1000 & 1010
1010	Rubbish Pit (4.17 + x 1.80 + x 1.00 m+) Large irregular elongated oval in plan. Very steep almost vertical sides, irregular base	1011	Dark brown grey, loose sandy silt	Modern 20 th Century	Contained parts of a fridge, metal barrel and a bike – Not retained	Cut by 1008

TRENCH 2

Deposit Table

Trench No 2	Orientation NE - SW	Height AO	D 1.40m	Shot No DP 6	
Sample Section No	Location		Facing		
2	NE	E Side	SW Facing		
Context No	Depth	Deposit Descriptio	n		
1000	0.00 – 0.31m	Levelling Layer. Mi modern CBM debris	d grey brown, I	oose sand, silt and clay &	
1001	0.31 – 0.81m	Agricultural Subsoil.	Light orange gre	ey, friable sandy silt	



1002	0.81 m+	Natural Drift Geology.	Mid yellow orange,	loose silty sand and
			3 .	,
		gravel.		

Context Descriptions

Feature Context	Feature Type & Description (m)	Layer/Fill Context	Layer/Fill Description	Spot Date	Finds /g (sherds or number)	Other
1012	Rubbish Pit (4.27 x 0.32+ x 1.01m+) Elongated oval in plan, gentle sloping sides, irregular base	1013	Mid orange grey, compact sand, silt and clay mixed with hard-core and rubble	Modern 20 th Century	Contained building debris- Not retained	Cut by 1000



APPENDIX 2 OASIS SHEET

OASIS ID: britanni1-157030

Project details

Project name Short description of the

project

46-48 High Street, Needham Market, Suffolk: Trial Trench Evaluation In August 2013 Britannia Archaeology Ltd (BA) undertook an archaeological trial trench evaluation on 46 - 48 High Street. Needham Market, Suffolk (NGR TM 089 550) in advance of the residential development of the site. Background research for the project indicated that evidence for Medieval and Post-medieval backvard/industrial activity associated with the buildings of the Medieval Town Core would most likely be encountered. The evaluation revealed five phases of activity, the most recent phase comprised the laying of the concrete car park. This surface was removed prior to excavation of the trial trenches. A second phase of modern activity comprising rubbish pits 1006 and 1008 cut through Levelling Layer 1000. This layer 1000 formed the third phase of activity truncating and sealing existing modern features and preparing the site for the laying of the concrete. The fourth phase of modern activity comprised rubbish pits and an early modern wall (1004) relating to structures associated with the buildings fronting High Street. The final phase relates to earlier agricultural activity and was a homogenous subsoil layer (1001). Despite the high potential for medieval and post medieval back-yard/industrial activity no features predating the early modern period were present.

Start: 19-08-2013 End: 20-08-2013

NDM035 - Sitecode

Previous/future work No / No

Any associated project

reference codes

Type of project

Project dates

Field evaluation

Site status None

Current Land use Other 13 - Waste ground MODERN BUILDINGS Modern Monument type

Significant Finds NONE None

Methods & techniques "Sample Trenches"

Small-scale (e.g. single house, etc.) **Development type**

Prompt Direction from Local Planning Authority - PPS Position in the planning After full determination (eg. As a condition)

process

Project location

Country England

SUFFOLK MID SUFFOLK NEEDHAM MARKET 46-48 High Street, Site location

Needham Market, Suffolk

0 Hectares Study area

TM 089 550 52 1 52 09 11 N 001 03 14 E Point Site coordinates

Height OD / Depth Min: 20.29m Max: 20.59m

Project creators Name of Organisation Britannia Archaeology Ltd

Project brief originator Local Planning Authority (with/without advice from County/District

Archaeologist)

Tim Schofield Project design originator Project director/manager Martin Brook **Project supervisor** Martin Brook Type of sponsor/funding Developer



body

Project archives

Physical Archive Exists? No

Physical Archive recipient SCCAS/CT
Physical Archive ID NDM035
Digital Archive recipient Suffolk HER
Digital Archive ID NDM035

Digital Contents "Stratigraphic", "Survey"

Digital Media available "Database' 'Images raster / digital photography' 'Images vector'

'spread sheets' 'Survey' 'Text"

Paper Archive recipient Suffolk HER Paper Archive ID NDM035

Paper Contents "Stratigraphic' 'Survey"

Paper Media available "Context sheet", "Correspondence", "Drawing", "Map", "Microfilm",

"Miscellaneous Material", "Photograph", "Plan", "Report", "Section",

"Survey"

Project bibliography 1

Publication type Grey literature (unpublished document/manuscript)

Title 46 - 48 HIGH STREET, NEEDHAM MARKET, SUFFOLK,

ARCHAEOLOGICAL EVALUATION

Author(s)/Editor(s) Brook, M.
Other bibliographic details R1034
Date 2013

Issuer or publisher Britannia Archaeology LTD

Place of issue or publication Stowmarket, Suffolk

Description A4 bound report with A3 fold-out figures

URL www.britannia-archaeology.com

Entered by Martin Brook (martin@britannia-archaeology.com)

Entered on 25 September 2013



Appendix 3

3.1 Events Table

Event ID	Event Name	E	N	Pref. Code	Description		
ESF19271	8 High Street, Needham Market	609011	254830	NDM 023	Continuous monitoring of footings for extension to C16th timber framed house revealed no archaeological finds or features. Project status: Complete Yes, validated Yes. Previous/Future Work: Previous No, Future Not known.		
ESF19311	2 Crown Street, Needham Market	608894	255232	NDM 020	Monitoring of small development (house extension) No archaeology found Project status: Complete Yes, Validated Yes Previous/Future Work: Previous No, Future Not known Planning Application No. 1856/06		
ESF19481	Woodwards Lane, High Street	608703	255121	NDM 024	Monitoring of footing trenches revealed no archaeological features or finds (S1). Everett L, SCCAS 2007/199.		
ESF19499	139 High Street, Needham Market	608665	255282	NDM Misc	Monitoring of footing trenches revealed two yard surfaces of probable post medieval date, overlying undisturbed natural subsoil. Gardner R, SCCAS monitoring 2006/105		
ESF19539	Sommers M, SCCAS	608554	255350	NDM 018	Monitoring of residential development. No significant archaeology identified. Project status: Complete Yes, Validated Yes Previous/Future Work: Previous No, Future No Planning Application No. 1134/03 monitoring 2004/003		
ESF19545	10 Hawksmill Street	608854	255318	NDM 019	Condition report for two spigot mortar emplacements Project status: Complete Yes, Validated Yes Previous/Future Work: Previous No, Future Not known HER event no. NDM 019 Planning Application No. 424/04, Field observation,		
ESF19724	10 Hawksmill Street	608854	255318	NDM 019	Monitoring of groundworks only revealed 1.6m of made-ground Project status: Complete Yes, Validated Yes Previous/Future Work: Previous No, Future No Associated Identifiers: HER event no. NDM 019 Planning Application No. 424/04 NMR No. 1444011		
ESF20034	Land Adjacent to The Three Tuns, Hawks Mill Lane,	608736	255310	NDM Misc	Despite the sites location within the core of the medieval town, no evidence for concentrated occupation or other activity was identified, either as artefactual evidence or incised features. However, this may be a result of the significant modern		



	Needham Market				disturb. Monitoring.
ESF20035	12 Crown Street, Needham Market	608931	255177		Monitoring of garage footings revealed only garden soil and make-up layers, no archaeological features or finds were found. Archaeological monitoring.
ESF20094	St Mary's Bridge Survey, Needham Market	608944	255405	NDM 021	An archaeological investigation, consisting of a documentary search, survey and monitoring was undertaken as part of a programme of work to repair St Mary's Bridge, Needham Market. The current concrete bridge has stood since 1922 but beneath it timbers.
ESF20210	Sparrows Yard, Crown Street, Needham Market	608998	255086	NDM 029	Monitoring of the groundworks revealed no archaeological features or finds. Monitoring on land opposite.
ESF20210	Sparrows Yard, Crown Street, Needham Market	608998	255086	NDM 029	Monitoring of the groundworks revealed no archaeological features or finds. Monitoring on land opposite.
ESF21244	Bosmere Primary School Needham Market	608585	254803	NDM 028	Evaluation and Monitoring

3.2 Monuments Ellipse Table

Mon UID	Name	E	N	Pref. Code	Period	Mon. Types	Summary
MSF11555		609200	255400	CRM 024	19th	WINDMILL,	Post mill, moved from CRM 023 before 1880, converted
					century to	DOVECOTE	into a dovecote circa 1860.
					Modern		
MSF1586	7 Priestley Road	608615	254975	NDM 005	Roman	FINDSPOT	Rom coin of Trajan (AD 98-117) (RIC 385).
MSF16373	95 High Street	608790	255110	NDM 012	Roman	ARTEFACT SCATTER	Rom & Med pottery recovered during development (of small extension) to rear of 95 High Street by(?) Mrs Sheila Herring (S1).
MSF16374	95 High Street	608790	255110	NDM 012	Medieval	ARTEFACT SCATTER	Rom & Med pottery recovered during development (of small extension) to rear of 95 High Street by(?) Mrs Sheila Herring (S1).
MSF16625		608860	255430	NDM 015	18th century to 19th	BRIDGE	Bridge shown on Hodskinson's 1783 map, on line of former course of River Gipping shown on Saxton's and Speede's maps, 1575 and 1610 (S2)(S3).



46 – 48 High Street, Needham Market, Suffolk Archaeological Evaluation

					century		
MSF5357	111 High Street	608710	255160	NDM 002	Medieval	ARTEFACT	Sherds, grey ware, square section rim, sagging base.
						SCATTER	
MSF5359	Primary School,	608600	254800	NDM 004	Roman	ARTEFACT	Pottery.
	Quintin Road.					SCATTER	

3.3 Monuments Region Table

Mon. UID	Name	E	N	Pref. Code	Period	Mon. Types	Summary
MSF11325		609025	255061	NDM Misc	19th century	GAS WORKS	Needham Market town gas works, built 1847
					to 20th		(S1).
					century		
MSF13644	Church of St	608770	255180	NDM 007	Medieval	CHURCH	Church of St John the Baptist: Hammerbeam
	John the Baptist						roof, arched braces supporting them are hidden
							by a boarded coving.
MSF14022	The Pightle	608885	255135	NDM 008	Early	FEATURE, RING	May 1993: Two trial trenches were dug exposing
					Mesolithic to	DITCH, PIT,	the subsoil surface.
					Late Iron Age	DITCH	
MSF14023	The Pightle	608885	255135	NDM 008	Roman	SITE	May 1993: During trial trenching a number of
							archaeological features were exposed, one of
							which contained Rom pottery.
MSF14024	The Pightle	608885	255135	NDM 008	Saxon	FEATURE, PIT,	May 1993: Two trial trenches with a total length
						DITCH,	of 97.5m were machine dug in advance of
						GRUBENHAUS	development.
MSF14025	The Pightle	608885	255135	NDM 008	Medieval	FEATURE, POST	May 1993: Trial trenching exposed a number of
						HOLE, OVEN,	Med features including post holes, pits and a
						PIT, SITE	possible ditch.
MSF23210	Gooserye Farm;	609100	255174	CRM 057	Medieval to	MOAT, HOUSE	Stanford (or Srunford?) Hall named (unclearly)
	The Old Hall;				Post Medieval		and depicted as substantial building in centre of
	Bridge Farm						rectilinear moated enclosure (entrance to S) on
	(1880s);						OS 1st ed map of 1837. Listed Building.
	Stanford Hall						



	(1836)							
MSF23643	139 High Street	608665	255282	NDM Misc	Post Medieval	YARD	Monitoring of footing trenches revealed two yard surfaces of probable post medieval date, overlying undisturbed natural subsoil.	
MSF23700	10 Hawksmill Street	608849	255335	NDM 019	Second World War	SPIGOT MORTAR EMPLACEMENT	Two spigot mortar emplacements, to defend the river crossing.	
MSF23700	10 Hawksmill Street	608849	255335	NDM 019	Second World War	SPIGOT MORTAR EMPLACEMENT	Two spigot mortar emplacements, to defend the river crossing.	
MSF23966	Needham Market	608847	255005	NDM 026	Medieval	TOWN, MARKET	The Medieval town of Needham Market.	
MSF23967	Friend's Meeting House	608787	255057	NDM 027	Post Medieval	CEMETERY, CHAPEL	Friend's Meeting House (rear of Post Office, 89 High Street) - Quaker meeting place (Plymouth Brethren Chapel) and burial ground (shown on 1880s OS map - others not checked).	
MSF24369	St Mary's Bridge Survey, Needham Market	608944	255406	NDM 021	Post Medieval	BRIDGE	Archaeological investigation, documentary, survey and monitoring identified timbers and brick abutments probably contemporary with the construction of the navigation c.1793.	
MSF24814	Creeting Lock	608910	255518	CRM 064	Post Medieval	LOCK	Lock on River Gipping shown on 1880's O.S. map.	
MSF24849	Hawks Mill (1880s)	608854	255407	NDM 022	Post Medieval	WATERMILL, LEAT	Hawks (water) Mill on River Gipping. Former mill (construction date unknown) mapped by Hodskinson (1783) and Bowen (1755). Replacement built 1884.	

3.4 Listed Building Table

Desig. UID	Name	Grade	E	N	Pref. Ref	Curators Notes
DSF3966	GOOSERYE	П	609046	255441	279317	Type and date: Late C15 or Early C16 OPEN HALL HOUSE.
	FARMHOUSE					Date: from 1467 to 1532
						Type and date: Late C15 or Early C16 FARMHOUSE. Date:
						from 1467 to 1532



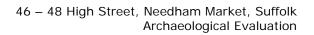
						Type and date: Mid C16 OPEN HALL HOUSE. Date: from 1533 to 1566 Type and date: Late C15 or Early C
DSF4308		11	608757	255294	406991	Type and date: C15 OPEN HALL HOUSE. Date: from 1400 to 1499 Type and date: C15 TIMBER FRAMED HOUSE. Date: from 1400 to 1499 Type and date: C19 HOUSE. Date: from 1800 to 1899 Type and date: PUBLIC HOUSE.
DSF4342	CHAIN HOUSE	II	609005	254761	407543	Type and date: C16 TIMBER FRAMED HOUSE. Date: from 1500 to 1599 Type and date: C16 FARMHOUSE. Date: from 1500 to 1599 Type and date: c1800 FARMHOUSE. Date: from 1780 to 1820 Type and date: C19 FARMHOUSE. Date: from 1800 to 1899 Type and date: C20
DSF4343		П	608973	254814	436905	Type and date: Mid C16 JETTIED HOUSE. Date: from 1533 to 1566 Type and date: C19 HOUSE. Date: from 1800 to 1899
DSF4344	THE OLD TOWN HALL	11	608871	254968	436911	Type and date: 1866 TOWN HALL. Date: 1866 Type and date: Now SHOP. Type and date: DATE STONE.
DSF4345		11	608810	255051	436919	Type and date: Early C15 TIMBER FRAMED HOUSE. Date: from 1400 to 1432 Type and date: Early C15 OPEN HALL HOUSE. Date: from 1400 to 1432 Type and date: c1600 HOUSE. Date: from 1580 to 1620 Type and date: Mid C19 HOUSE. Date: from 1833 to 1866



DSF4346	FORMER QUAKER MEETING HOUSE BEHIND NUMBERS 87 AND 89 HIGH STREET	II	608786	255052	436921	Type and date: c1772 FRIENDS MEETING HOUSE. Date: from 1752 to 1792 Type and date: C19 FRIENDS MEETING HOUSE. Date: from 1800 to 1899 Type and date: C18/C19 GRAVESTONE. Date: from 1700 to 1899 Type and date: OUTBUILDING. Type and date: c1772 TIM
DSF4347		*	608782	255092	436923	Type and date: c1600 TIMBER FRAMED HOUSE. Date: from 1580 to 1620 Type and date: Early C18 HOUSE. Date: from 1700 to 1732 Type and date: C18 and C19 VICARAGE. Date: from 1700 to 1899
DSF4348	THE LIMES HOTEL	11*	608772	255121	436925	Type and date: c1500 TIMBER FRAMED BUILDING. Date: from 1480 to 1520 Type and date: Late C16 BUILDING. Date: from 1567 to 1599 Type and date: Late C18 BUILDING. Date: from 1767 to 1799 Type and date: 1771 BUILDING. Date: 1771 Type and date: INN.
DSF4349		II	608888	254997	436943	Type and date: Early C16 JETTIED HOUSE. Date: from 1500 to 1532 Type and date: Late C16 HOUSE. Date: from 1567 to 1599 Type and date: SHOP.
DSF4350		II	608827	255090	436948	Type and date: Late C19 HOUSE. Date: from 1867 to 1899 Type and date: C16 STRUCTURE. Date: from 1500 to 159 Type and date: C18 STRUCTURE. Date: from 1700 to 1799
DSF4351		П	608684	255306	436961	Type and date: Mid or Late C16 TIMBER FRAMED HOUSE. Date: from 1533 to 1566



						Type and date: C19 HOUSE. Date: from 1800 to 1899
DSF4352		II	608788	255193	436968	Type and date: Late C15 WEALDEN HOUSE. Date: from 1467 to 1499 Type and date: C17 HOUSE. Date: from 1600 to 1699 Type and date: C18 HOUSE. Date: from 1700 to 1799 Type and date: C19 HOUSE. Date: from 1800 to 1899
DSF4353	RAILWAY STATION	11	609114	254881	436973	Type and date: 1849 RAILWAY STATION. Date: 1849 Type and date: WALL. Type and date: GATE. Type and date: LIGHT ENGINEERING WORKS.
DSF4354		II	608818	255038	436917	Type and date: c1500 TIMBER FRAMED HOUSE. Date: from 1480 to 1520 Type and date: c1500 CROSS PASSAGE HOUSE. Date: from 1480 to 1520 Type and date: C19 HOUSE. Date: from 1800 to 1899 Type and date: C20 HOUSE. Date: from 1900 to 1999
DSF4355		II	609032	254778	436935	Type and date: Mid C17 FREE SCHOOL. Date: from 1633 to 1666 Type and date: Mid C17 TIMBER FRAMED BUILDING. Date: from 1633 to 1666 Type and date: GUILDHALL. Type and date: Late C15 or Early C16 ARCHITECTURAL FRAGMENT. Date: from 1467 to 1532
DSF4359	OSTLER'S LODGE	II	608854	255055	436947	Type and date: Mid or Late C16 STABLE. Date: from 1533 to 1599 Type and date: Mid or Late C16 TIMBER FRAMED BUILDING. Date: from 1533 to 1599 Type and date: HOUSE.





						Type and date: c1980 HOUSE. Date: from 1975 to 1985
DSF4361		П	608802	255148	436952	Type and date: Early or Mid C16 JETTIED HOUSE. Date:
						from 1500 to 1566
						Type and date: Early C19 HOUSE. Date: from 1800 to 1832
						Type and date: Now BUTCHERS SHOP.
						Type and date: C19 SHOP. Date: from 1800 to 1899
						Type and date: C17 HOUSE.
DSF4363	SUNSET BLINDS AND	П	608744	255217	436957	Type and date: Early or Mid C19 BLACKSMITHS WORKSHOP.
	THE RELIC SHOP					Date: from 1800 to 1866
						Type and date: Early or Mid C19 TIMBER FRAMED
						BUILDING. Date: from 1800 to 1866
						Type and date: C20 SHOP. Date: from 1900 to 1999
DSF4364	PROSPECT HOUSE	П	609039	254762	436964	Type and date: Pre c1800 STRUCTURE.
						Type and date: c1800 HOUSE. Date: from 1780 to 1820
DSF4368	OFFICE AND	П	608739	255112	437907	Type and date: c1520-1550 TIMBER FRAMED BUILDING.
	WORKSHOP OF F					Date: from 1520 to 1550
	SPARROW AND SONS (BUILDERS)					Type and date: c1520-1550 STABLE. Date: from 1520 to 1550
	LIMITED, 20 METRES					Type and date: c1520-1550 BARN. Date: from 1520 to
	SOUTH WEST OF NUMBER 101 HIGH					1550
	STREET					Type and date: c1800 STABLE. Date: from 1780 to 1820
DSF4417	THE CROFT	П	608982	254863	436938	Type and date: Now COMMERCIAL OFFICE.
						Type and date: Early C17 TIMBER FRAMED HOUSE. Date:
						from 1600 to 1632
I						Type and date: Mid C19 HOUSE. Date: from 1833 to 1866



DSF4420	HALLGARTH HOUSE AND VARIATIONS	11	608686	255266	436933	Type and date: Mid C15 JETTIED HOUSE. Date: from 1533 to 1566 Type and date: 1482 DATE STONE. Date: 1482 Type and date: 1716 DATE STONE. Date: 1716 Type and date: Late C20 SHOP. Date: from 1967 to 1999 Type and date: HAIRDRESSERS SALON.
DSF4421		II	608824	255030	436915	Type and date: Early or Mid C16 JETTIED HOUSE. Date: from 1500 to 1566 Type and date: C18/C19 HOUSE. Date: from 1700 to 1899 Type and date: C17 HOUSE. Date: from 1600 to 1699 Type and date: C20 SHOP. Date: from 1900 to 1999 Type and date: COMMER
DSF4422	THE ALMSHOUSES	11	608865	254983	436912	Type and date: C16 or C17 ALMSHOUSE. Date: from 1500 to 1699 Type and date: C16 or C17 TIMBER FRAMED HOUSE. Date: from 1500 to 1699 Type and date: 1836 ALMSHOUSE. Date: 1836 Type and date: 1836 PLAQUE. Date: 1836
DSF4423		11	608786	255084	436922	Type and date: C15 OPEN HALL HOUSE. Date: from 1400 to 1499 Type and date: C15 JETTIED HOUSE. Date: from 1400 to 1499 Type and date: C17 HOUSE. Date: from 1600 to 1699 Type and date: C20 HOUSE. Date: from 1900 to 1999
DSF4424		П	608743	255224	436958	Type and date: Late C16 or Early C17 TIMBER FRAMED HOUSE. Date: from 1567 to 1632 Type and date: C19 HOUSE. Date: from 1800 to 1899 Type and date: C20 HOUSE. Date: from 1900 to 1999



DSF4425		II	608676	255316	436963	Type and date: C15 or Early C16 TIMBER FRAMED HOUSE. Date: from 1400 to 1532 Type and date: Mid C19 HOUSE. Date: from 1833 to 1866 Type and date: C15 or Early C16 OPEN HALL HOUSE. Date: from 1400 to 1532
DSF4426		II	608796	255184	436970	Type and date: Possibly C15 or Early C16 TIMBER FRAMED HOUSE. Date: from 1400 to 1532 Type and date: C18 and C19 HOUSE. Date: from 1700 to 1899
DSF4427	BAILEYS PLAICE AND THE SWAN INN	II	608982	254804	436904	Type and date: C17 TIMBER FRAMED HOUSE. Date: from 1600 to 1699 Type and date: C19 HOUSE. Date: from 1800 to 1899 Type and date: PUBLIC HOUSE. Type and date: SHOP.
DSF4428		H	608957	254842	436907	Type and date: C16 TIMBER FRAMED HOUSE. Date: from 1500 to 1599 Type and date: Early C19 HOUSE. Date: from 1800 to 1832 Type and date: C17 HOUSE. Date: from 1600 to 1699
DSF4445	VALLEY HOUSE	II	608786	255449	407539	Type and date: c1600 TIMBER FRAMED BUILDING. Date: from 1580 to 1620 Type and date: Mid C18 HOUSE. Date: from 1733 to 1766 Type and date: C18 and C19 HOUSE. Date: from 1767 to 1899
DSF4446		II	608826	255161	406985	Type and date: C14 TIMBER FRAMED BUILDING. Date: from 1300 to 1399 Type and date: C19 and Earlier HOUSE.
DSF5116	NUMBER 2 AND BOND'S FISH SHOP, (INCLUDING ATTACHED REAR RANGE NOW AN	П	608814	255145	406983	



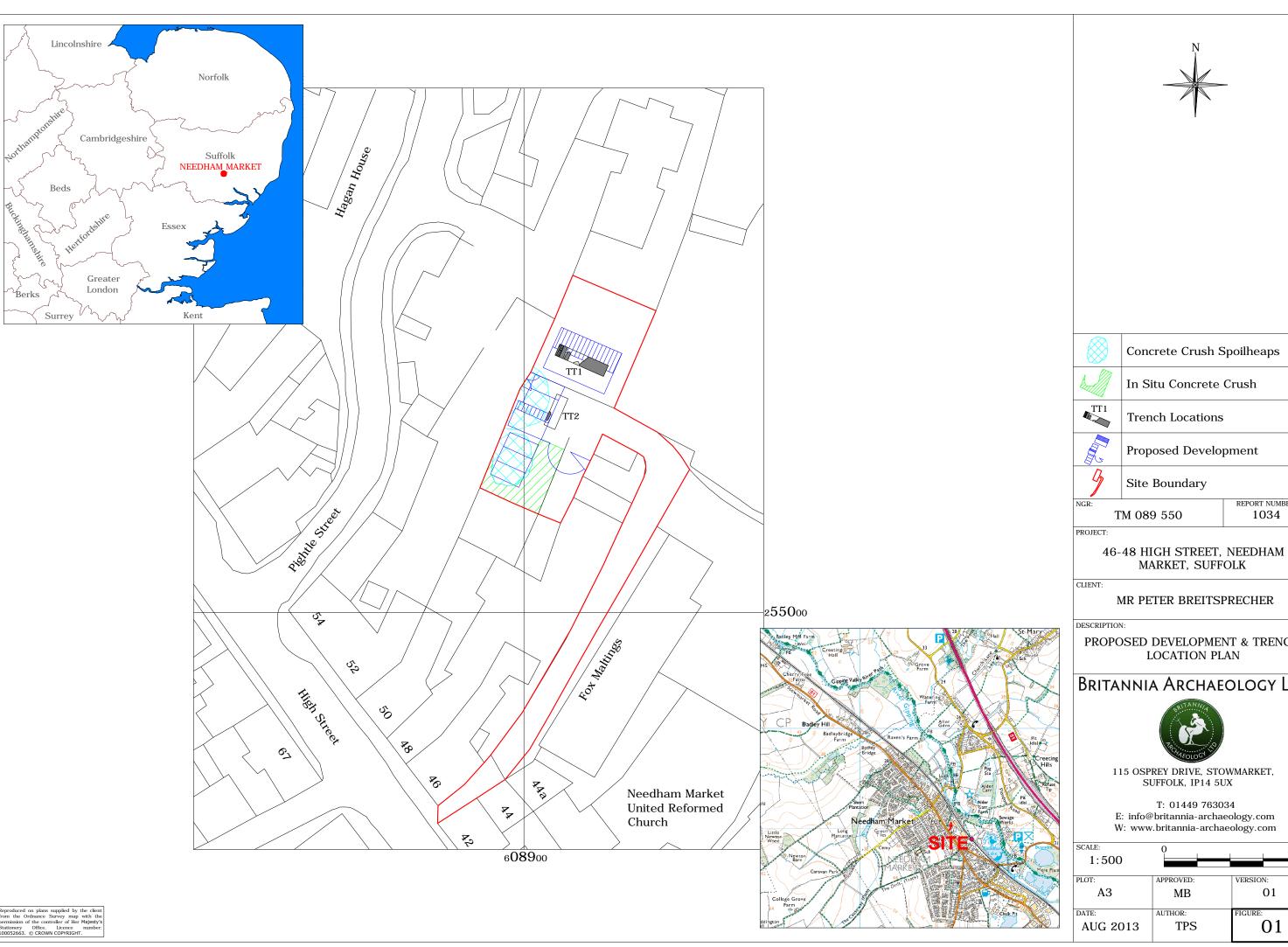
	_		1		
	OUTBUILDING OF THE				
	BULL INN)				
DSF5117		П	608757	255294	406990
DSF5118	ELTON HOUSE	П	608738	255233	407542
DSF5132	CORONATION COTTAGE	П	608678	255312	436962
DSF5135	DOCTOR'S SURGERY	П	608942	254873	436909
DSF5144	DENTIST'S SURGERY AND NUMBER 129 HIGH STREET (BARCLAYS BANK)	П	608723	255207	406981
DSF5571		П	608822	255149	406984
DSF5572		П	609055	254798	406986
DSF5574	BARN, 40 METRES SOUTH WEST OF NUMBER 1, (CHAIN HOUSE)	11	608983	254717	407545
DSF5585		11*	608738	255167	436928
DSF5586		П	608702	255252	436932
DSF5587	UNITED REFORMED CHURCH	П	608922	254960	436941
DSF5588		П	609042	254744	436965
DSF5589		П	608793	255188	436969
DSF5590		П	608804	255177	436971
DSF5591		П	608663	255245	436931
DSF5607	NUMBERS 110 (LAMPS) WITH OUTBUILDINGS ATTACHED TO REAR AND NUMBER 112	II	608725	255262	436959
DSF5609		П	608748	255148	436927
DSF5617		П	608996	254778	407547



	T	1		1	,	
DSF5618		11*	608813	255135	406982	
DSF5974		П	608776	255325	406992	
DSF5984	LONGVILLE HOUSE	П	608796	255296	407541	
DSF5985	THE SWAN INN	П	608976	254790	436900	
DSF5986		П	608962	254833	436906	
DSF5987	SILVER BIRCHES	П	608655	255297	436934	
DSF5988		П	608999	254836	436936	
DSF5989		П	608990	254853	436937	
DSF5990		П	608881	255008	436944	
DSF5991	PILLAR HOUSE	П	608791	255158	436953	
DSF5992		П	608756	255204	436956	
DSF5993	CROWLEIGH	П	608854	255001	436913	
DSF6008	BECK HOUSE	П	608824	255030	436916	
DSF6009	THE RAMPANT HORSE INN	П	609036	254806	436972	
DSF6017	HAWKS MILL (INCLUDING BRIDGE BENEATH ROAD ATTACHED TO WEST SIDE)	II	608880	255432	407540	
DSF6397	UVEDALE FARMHOUSE	П	609148	254680	406987	
DSF6398		П	609126	254706	406988	
DSF6399	HAWKSMILL COTTAGE	П	608785	255341	407538	
DSF6413	BARN 60 METRES SOUTH OF NUMBER 1 (CHAIN HOUSE)	П	608995	254702	407546	
DSF6414		П	608769	255130	436926	
DSF6415		П	608712	255273	436960	
DSF6419	NUMBERS 40	П	608896	254973	436942	



	1 /	1	1	1	T	
	(PARSONS), 40A, 42					
	AND 44 INCLUDING					
	ATTACHED					
	OUTBUILDINGS					
DSF6421		П	608811	255118	436950	
DSF6422	CHURCH OF ST JOHN THE BAPTIST	I	608775	255177	436954	
DSF6423	THE ANCIENT HOUSE	11*	608797	255250	436966	
DSF6434		П	608878	255022	436945	
DSF6435	BUGS BAR	П	608776	255100	436924	
DSF6770	BUCK OF FORMER POST MILL AT ALDER CARR FARM	П	609129	255256	279318	
DSF6816		П	608784	255337	406993	
DSF6831		П	608951	254852	436908	
DSF6832	CLOVELLY	П	608842	255006	436914	
DSF6833		NG	608728	255182	436930	
DSF6834		П	608965	254882	436939	
DSF6848		П	608961	254896	436940	
DSF6849		П	608805	255065	436920	
DSF6850		П	608729	255173	436929	
DSF6851		П	608861	255045	436946	
DSF6852		П	608820	255109	436949	
DSF6853		П	608760	255198	436955	
DSF6854		П	608784	255201	436967	
DSF6856	OUTBUILDING 20 METRES SOUTH WEST OF NUMBER 1 (CHAIN HOUSE)	П	609021	254739	407544	





	Concrete Crush Spoilhe	aps
	In Situ Concrete Crush	
TT1	Trench Locations	
	Proposed Development	
Z	Site Boundary	
NGR:	REPOR'	Γ NUMBER:

TM 089 550

MR PETER BREITSPRECHER

MARKET, SUFFOLK

1034

DESCRIPTION:

PROPOSED DEVELOPMENT & TRENCH LOCATION PLAN

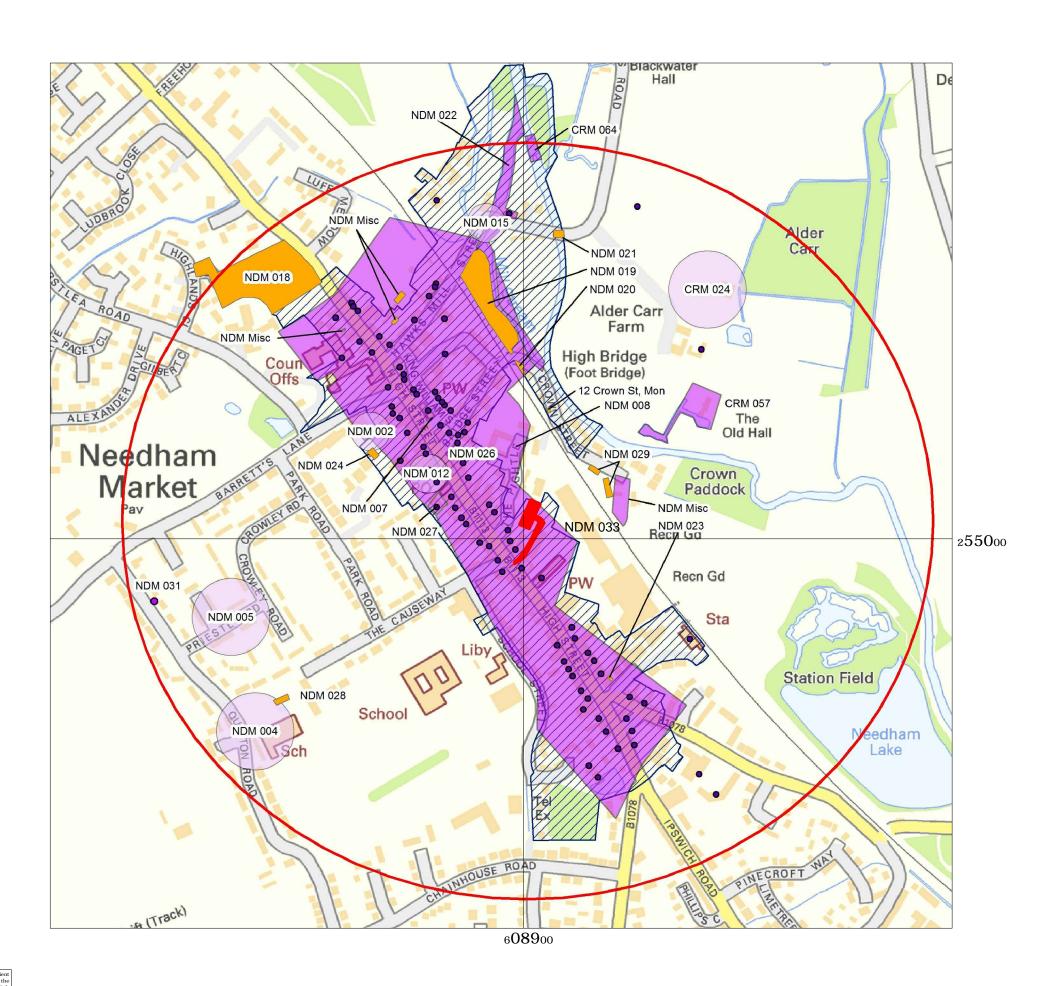
Britannia Archaeology Ltd



115 OSPREY DRIVE, STOWMARKET, SUFFOLK, IP14 5UX

T: 01449 763034 E: info@britannia-archaeology.com W: www.britannia-archaeology.com

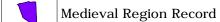
SCALE:	0	20m
1:500		
PLOT:	APPROVED:	VERSION:
A3	MB	01
	1,12	
DATE:	AUTHOR:	FIGURE:
AUG 2013	TPS	01
1100 2010	11.5	01





Post-medieval Region
Record

Post-medieval Monument Record



Listed Building Monument Record



Site Boundary

NGR: REPORT NUMBER: 1034

PROJECT:

46-48 HIGH STREET, NEEDHAM MARKET, SUFFOLK

CLIENT:

MR PETER BREITSPRECHER

DESCRIPTION:

HER SEARCH DATA PLAN

Britannia Archaeology Ltd



115 OSPREY DRIVE, STOWMARKET, SUFFOLK, IP14 5UX

T: 01449 763034

E: info@britannia-archaeology.com W: www.britannia-archaeology.com

SCALE: 1:5000	0	200m
PLOT: A3	APPROVED: MB	VERSION: 01
AUG 2013	AUTHOR: TPS	FIGURE: 02

Reproduced on plans supplied by the clie from the Ordnance Survey map with the permission of the controller of Her Majesty

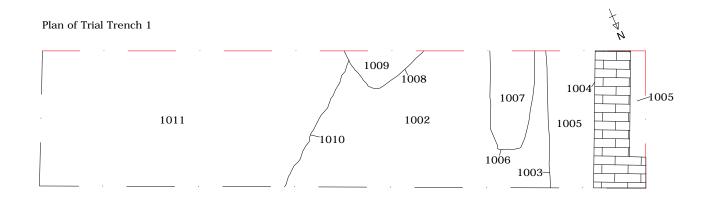



DP3 Sample Section 1, Post-excavation, Looking SW



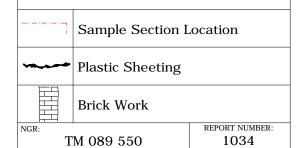
DP4 Trial Trench 1, Post-excavation, Looking NW

Sample Section 1 NWֶISW 1000 1000 1000 1000 1009 1007 1011 1001 1005 1005 1008 1002 1006 1004









PROJECT:

46-48 HIGH STREET, NEEDHAM MARKET, SUFFOLK

CLIENT:

MR PETER BREITSPRECHER

DESCRIPTION:

TRENCH 1, ARCHAEOLOGICAL DP'S, SECTION & PLAN

Britannia Archaeology Ltd



115 OSPREY DRIVE, STOWMARKET, SUFFOLK, IP14 5UX

T: 01449 763034

E: info@britannia-archaeology.com W: www.britannia-archaeology.com

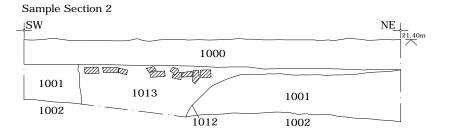
SCALE: 1:50	0	2m
PLOT: A3	APPROVED: MB	VERSION: 01
DATE: AUG 2013	AUTHOR: TPS	FIGURE:

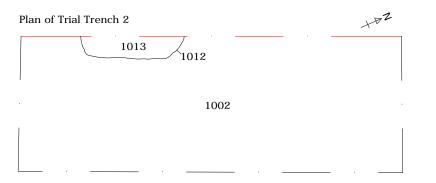



DP5 Trial Trench 2, Post-excavation, Looking NE



DP6 Trial Trench 2, Sample Section 2, Looking North









Sample Section Location

Ceramic Building Material

REPORT NUMBER: TM 089 550 1034

PROJECT:

46-48 HIGH STREET, NEEDHAM MARKET, SUFFOLK

CLIENT:

MR PETER BREITSPRECHER

DESCRIPTION:

TRENCH 2, ARCHAEOLOGICAL DP'S SECTION & PLAN

Britannia Archaeology Ltd



115 OSPREY DRIVE, STOWMARKET, SUFFOLK, IP14 5UX

T: 01449 763034 E: info@britannia-archaeology.com W: www.britannia-archaeology.com

SCALE:	0	2m
1:50		
PLOT:	APPROVED:	VERSION:
A3	MB	01
DATE:	AUTHOR:	FIGURE:
AUG 2013	TPS	1 04
1100 2010	110	l O I